
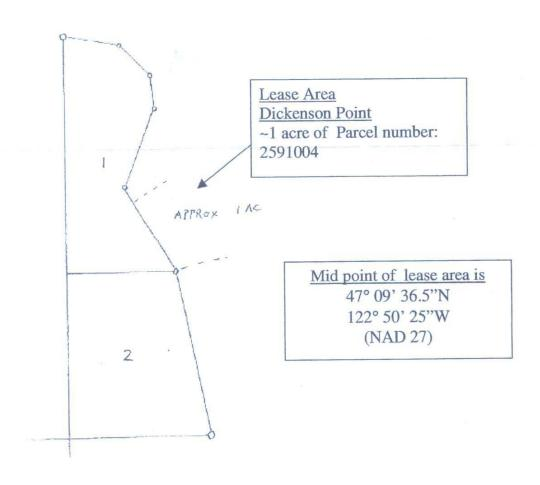
### GEODUCK AQUACULTURE LEASE AREA #2—DICKENSON POINT




### **Dickenson Point**

A portion of Government Lot 1, Section 5, T19N, R1W, W.M.

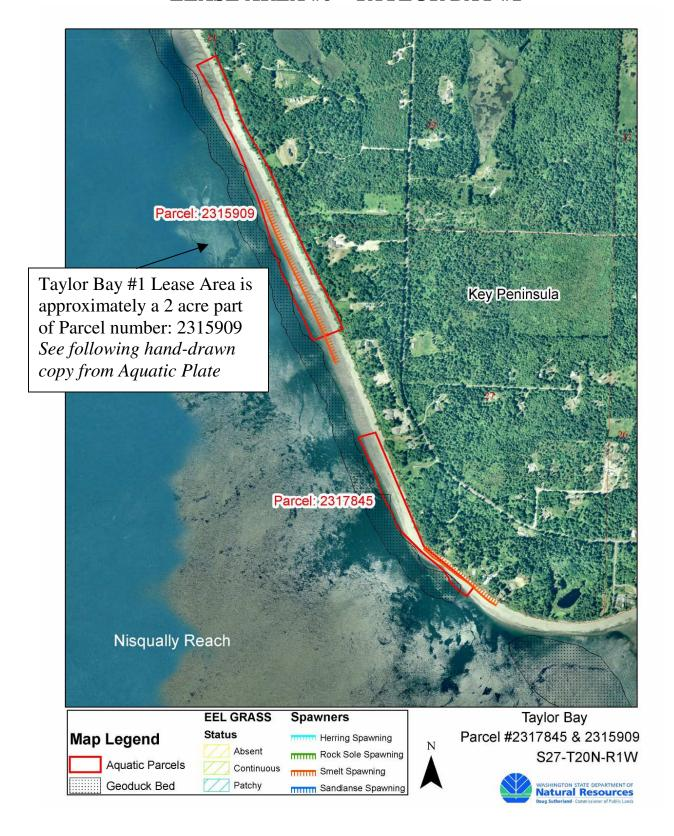


### **Dickenson Point**

A portion of Government Lot 1, Section 5, T19N, R1W, W.M.

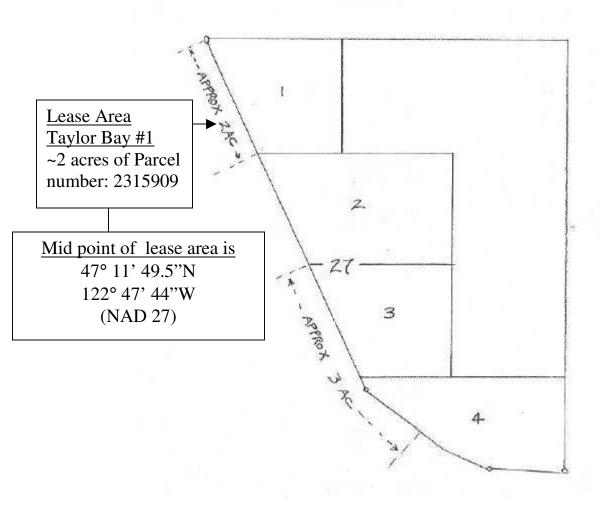


### GEODUCK AQUACULTURE LEASE AREA #6—TAYLOR BAY #1

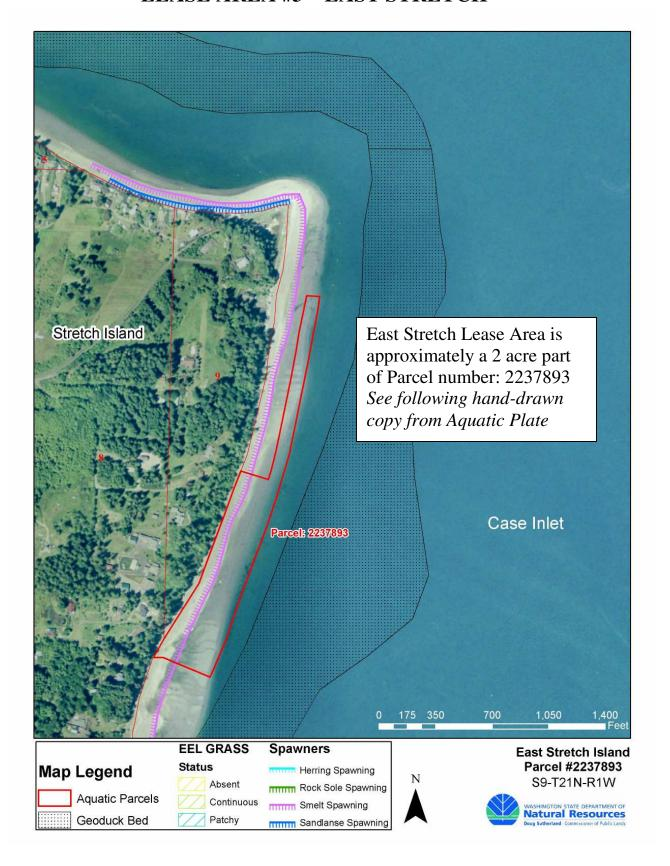


# TAYLOR BAY

Government Lots 1, 3 and a portion of 4 Section 27, T20N, R1W, W.M.

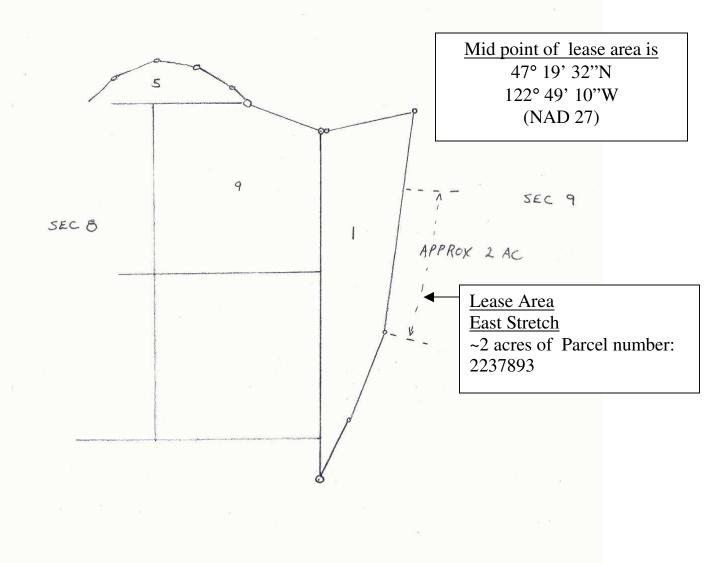


### GEODUCK AQUACULTURE LEASE AREA #3—EAST STRETCH

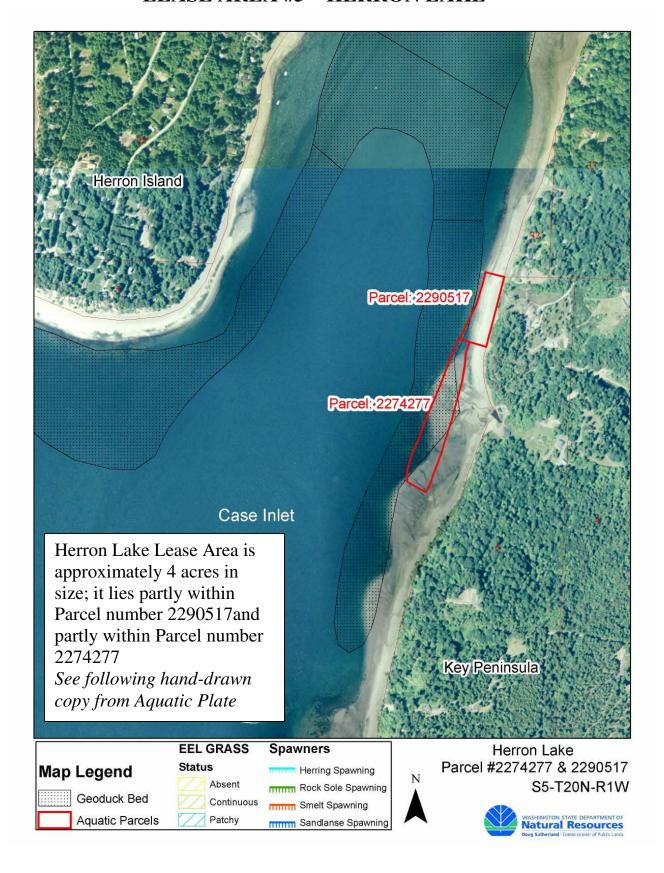


### **East Stretch**

Government Lot 1, Section 9, T21N, R1W, W.M.

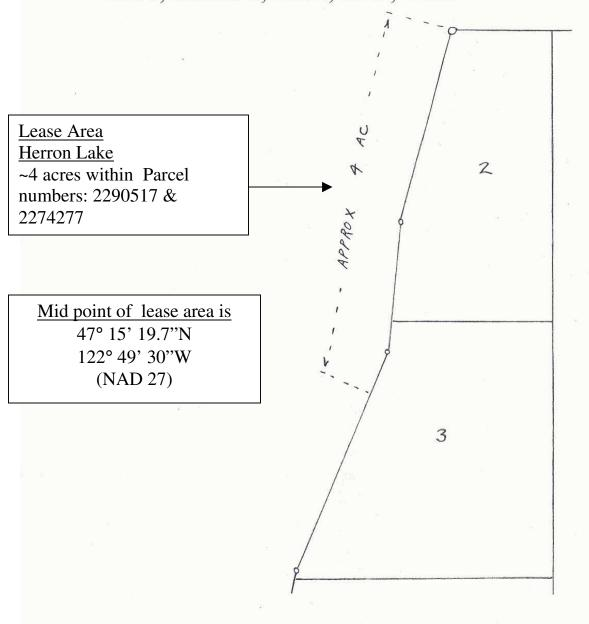


### GEODUCK AQUACULTURE LEASE AREA #5—HERRON LAKE

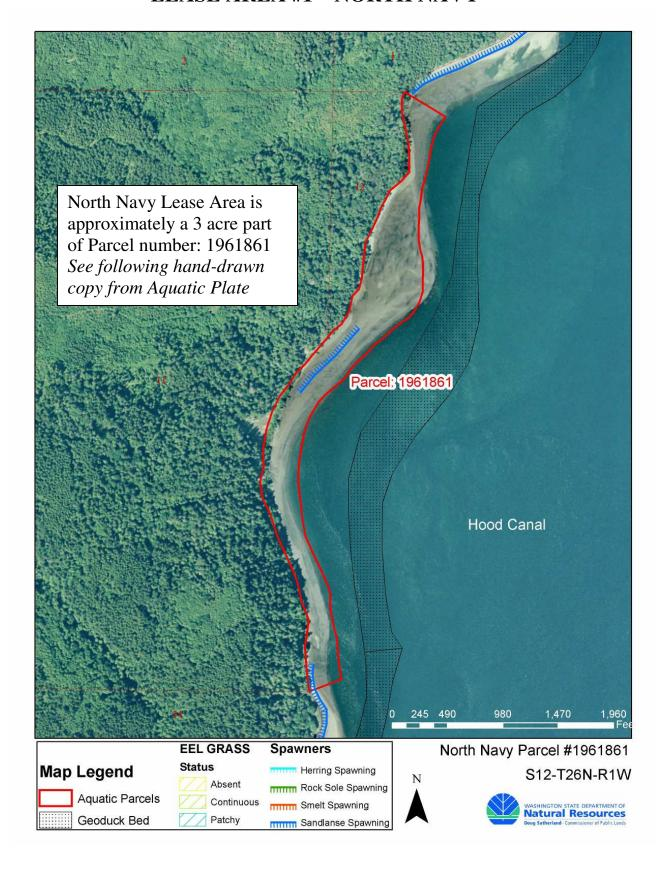


# **Herron Lake**

Government Lot 2 and portion of Government Lot 3, Section 5, T20N, R1W, W.M.

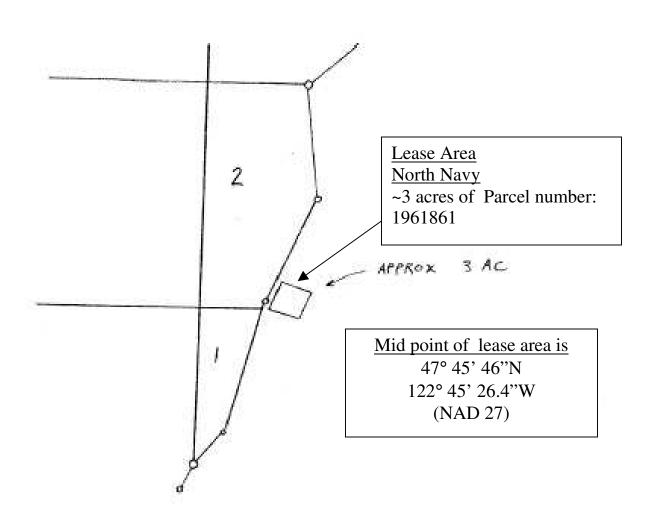


#### GEODUCK AQUACULTURE LEASE AREA #1—NORTH NAVY

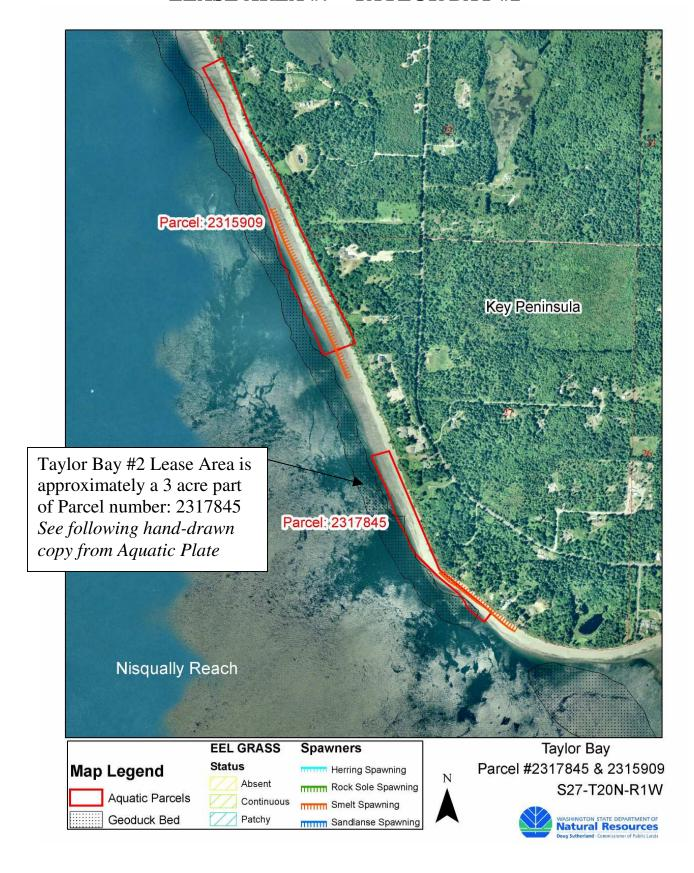


# North Navy

A portion of Government Lot 2, Section 12, T26N, R1W, W.M.

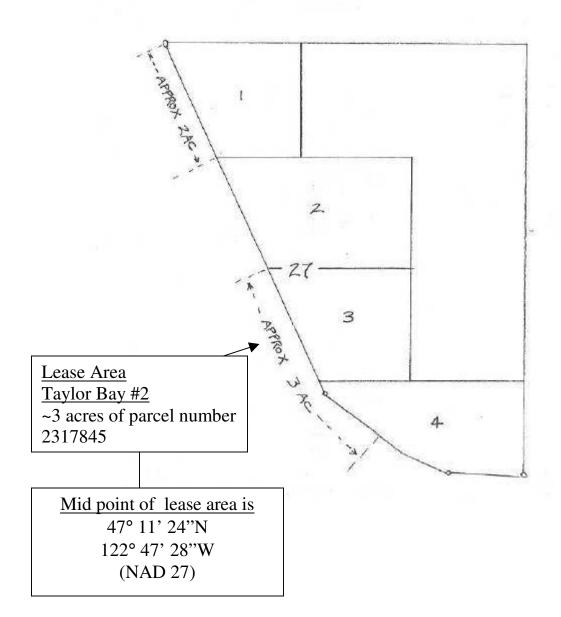


### GEODUCK AQUACULTURE LEASE AREA #7—TAYLOR BAY #2

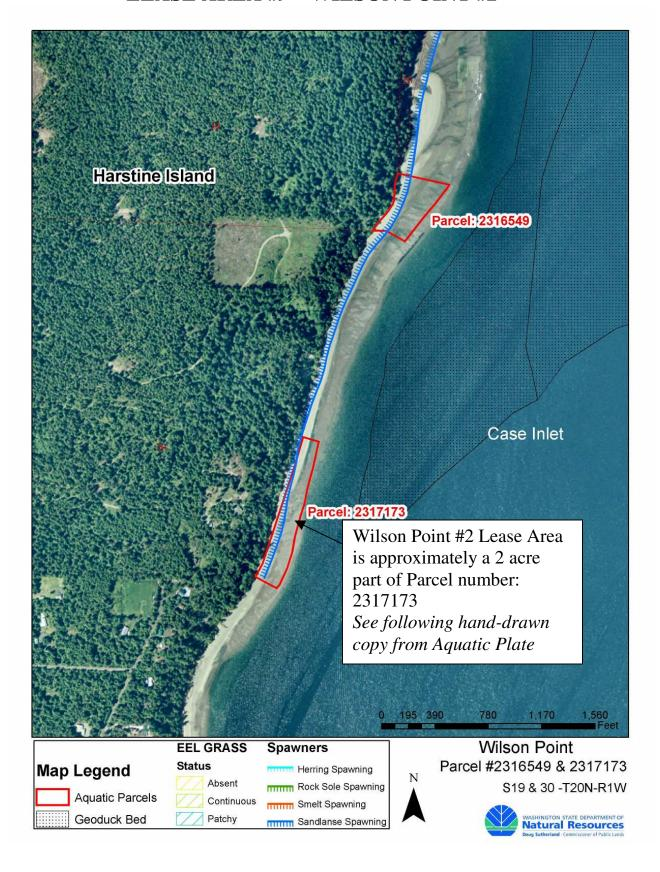


# TAYLOR BAY

Government Lots 1, 3 and a portion of 4 Section 27, T20N, R1W, W.M.



#### GEODUCK AQUACULTURE LEASE AREA #9—WILSON POINT #2



# **Wilson Point**

Government Lot 2, Section 19 Government Lots 1 and 2, Section 30 T20N, R1W, W.M.

